Jackson Highway & Grant Line East Visioning Study



Policy Planning Commission Workshop September 9, 2008







Tonight's Workshop

1. Introduction and Background	Dave Defanti	5 min.						
2. Overview of Process								
 Information Gathering 	Jon Hilliard	5 min.						
 Outreach 	Sarah Kennedy	5 min.						
3. Preliminary Results								
 Policy Doc - Major Themes 	Lindsay Brown	5 min.						
 Policy Doc - Design Guidelines 	Rameeta Garewal	5 min.						
 Conceptual Vision Maps 	Rameeta Garewal	5 min.						
4. Conclusion	Dave Defanti							

Background

erson occupying a ce to face, from vis

t of the genus [Spanish from


> of the body, orin, pl. of

Spain until 711. 2 informal an uncivilized or bar Visigothus)

vision / vizon / n. & v • n. 1 the act or faculty his vision). 2 a a thing or person seen supernatural or prophetic apparition. 3 a in the imagination (the romantic visions of beaches). 4 imaginative insight. 5 abili sighted way, e.g. in politics. 6 a per present in or as in a vision English from Old French

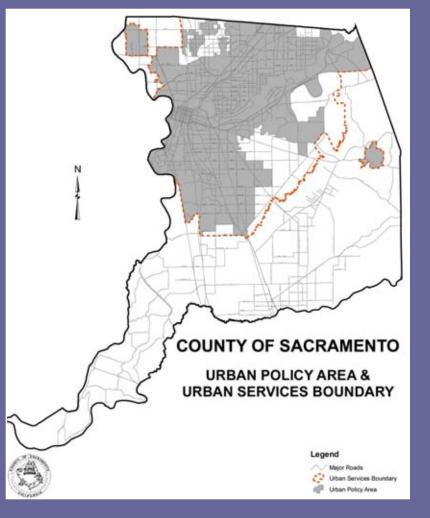
visionary

A History of Planning...



...and Growth Management

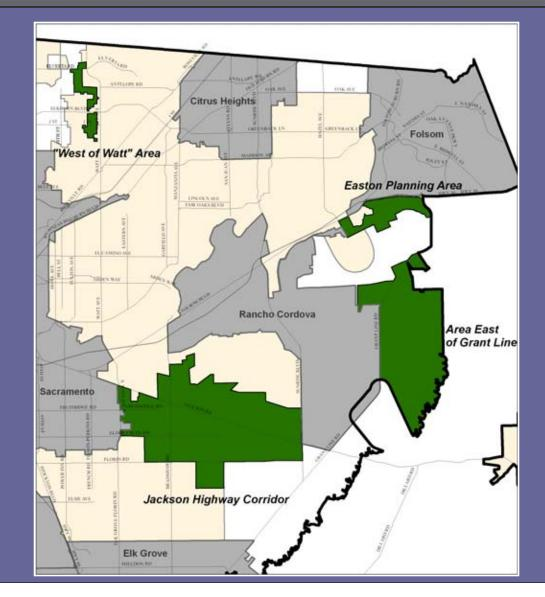
Two Growth Boundaries 1. Urban Services Boundary "Permanent" 2. Urban Policy Area "Flexible" Accommodate 20 year supply



Draft General Plan 2030

New Growth Areas Being Studied

- West of Watt
- Easton
- Jackson Highway
- Grant Line East

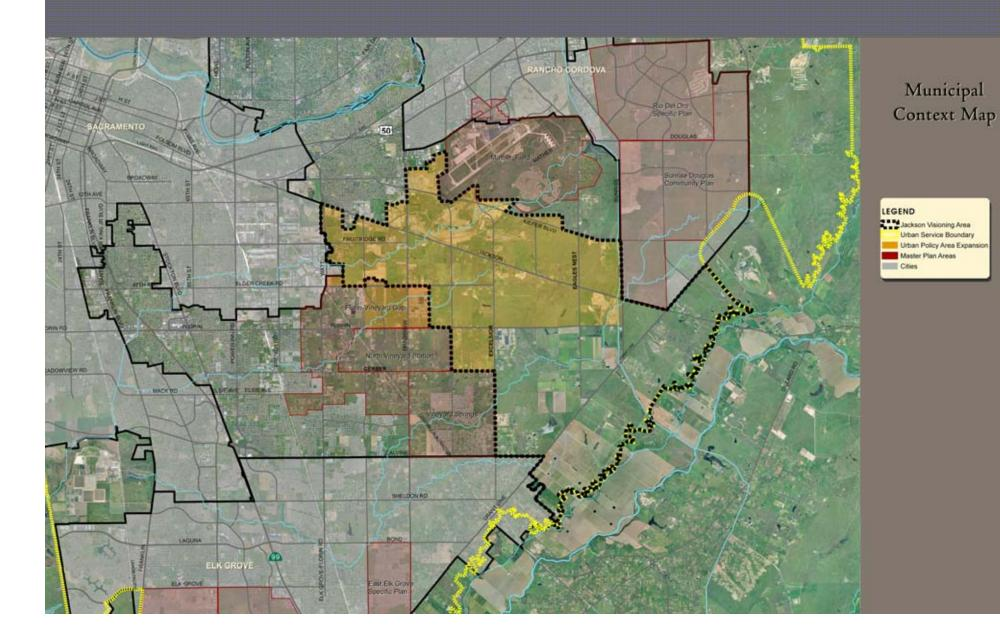


Why Study New Growth Areas?




- SACOG's Blueprint Vision
- New Growth Management Strategies
 - Infill
 - Commercial Corridors
 - Planned Communities
 - New Growth Areas

Jackson Highway Area

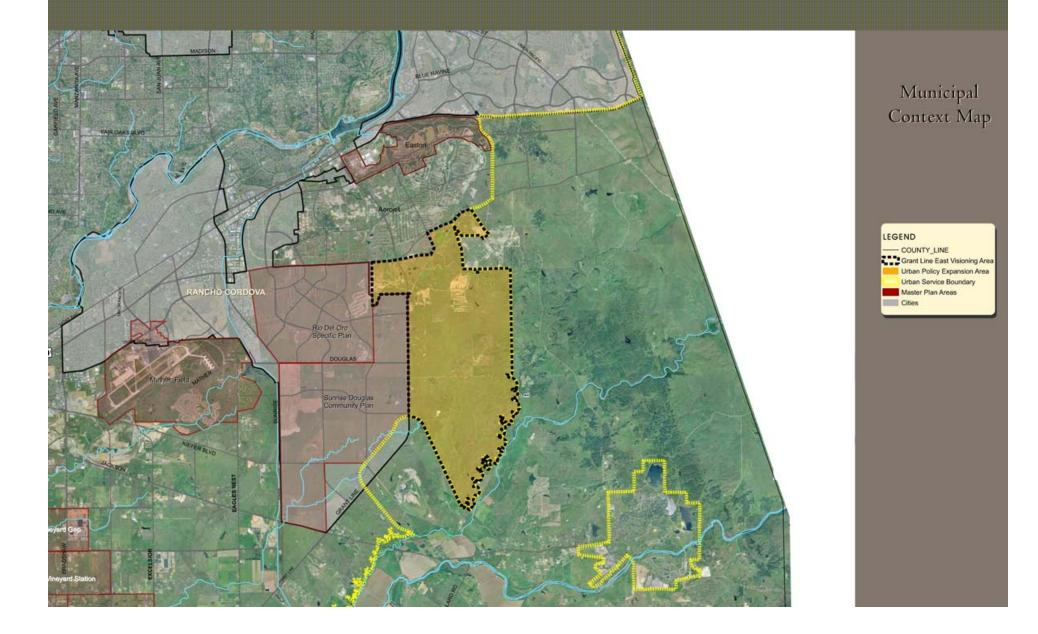


Why the Jackson Highway Area?

- Portion identified for growth in 1993 General Plan
- Surrounded by urban development
- Logical extension of infrastructure & services
- Reuse of mining sites




Grant Line East Area



Why the Grant Line East Area?

- Adjacent to planned urban development & within USB
- Nearby infrastructure & services
- Non-prime agricultural land and no floodplain issues
- Large landholdings under single ownership



Need for the Vision Studies



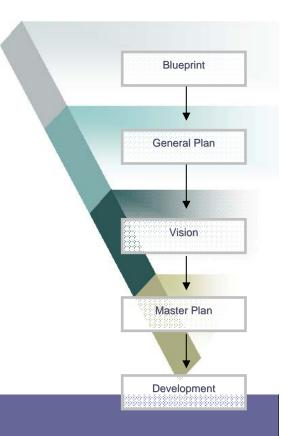
No overarching vision... and lots of questions!

- Blanket land use designations -no detail
- Basic policy direction in Draft General Plan, but nothing tailored to these areas
- Little information regarding how policies may translate into actual development
- Nothing to address post 2030

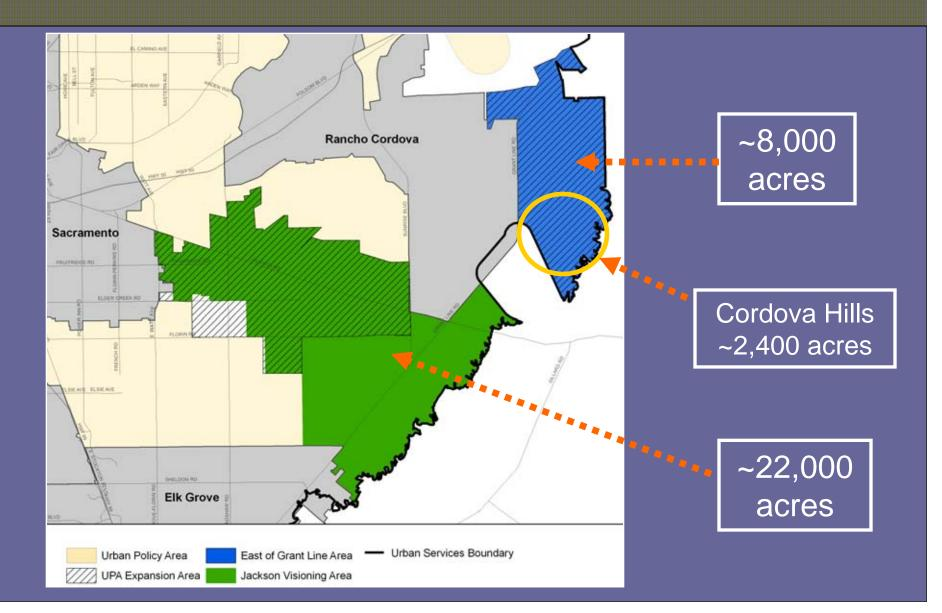
Purpose of the Vision Studies

Board directed staff to conduct process to...

- Create overarching vision
- Coordinate near-term and long-term decisions
- · Proactive rather than reactive
- Inform decisions to be made during Draft General Plan update process
- Guide potential future development



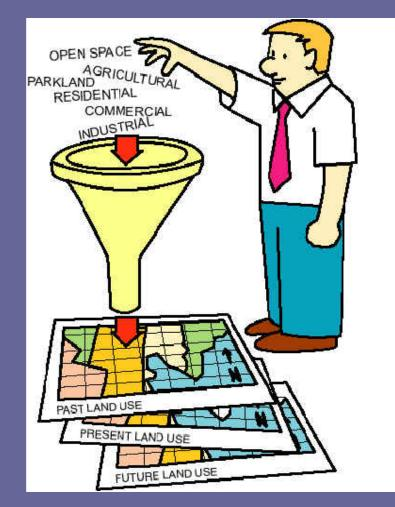
Visioning Areas



The Visioning Studies WILL...

Provide Direction for:

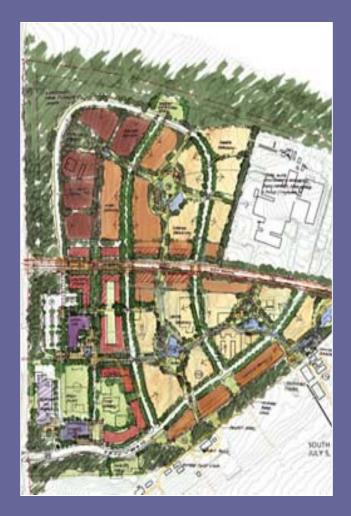
- Land Uses & Transportation
- Infrastructure Planning
- Habitat, Open Space and Agriculture Issues
- EG/RC/ED Connector
- Urban-Rural Transition
- Economic Opportunities



The Visioning Studies WILL...

Create:

- A cohesive, long range vision
- Policy plan
- Conceptual land use and circulation maps



The Visioning Studies will NOT...

- Expand the UPA
- Expand the USB
- Be tied to a certain timeframe
- Lead directly to development
- Be etched in stone





Initial Information Gathering

- Research & data collection
- Existing conditions & context report
- Base maps
- Stakeholder Interviews

Jackson Highway & Gener Line Ener Visioning Projects Staladalder Interiew Report February 29, 2001

The Groupy of Davianeem for variatember is visioning parses to grade pleasing efforts for the distance Rightery and Group Lang Even consistent. As a part of this parsers, the Grouper valuation appertisms for introductions through more-no-nose and used group another with Electric data. 24 anothers were apprecisated by Establishing to wave constraint by Exact the Compared, a framework-hand grade grade grade grade on the wave strated parsed byggang at Devenders (2007). But another were graded present of energy or the wave of devended byggang at Devenders (2007). But another were graded present on the strate of the strategies of the

This apper purifies a manage of the participant' serptoist and it together prop.

Municipalities

Indit separatement for the naive of horizonteen. Els Guerra and Randon' to determine herein of unborneding about the plotson. Higherey and Gon persons and done determined in the conversance, Els Guerra approximation questions expanding the riscissing protects between, it the same had not yet determined down to restric the assist, without Consul disordone, the nu dis Guy's detailed down to restric the assist, without Consul disordone, the nu dis Guy's detailed communication.

Both the notes of Environments and Enables Construct regression 1 is strong the sources or a carding higher level than control to through the protons, and experime individual is promotioned to surrough the dramaph tenperates, and experiment advances is approved to "streament that the world be aregued if there were announcing on protonsing as that forms world be aregued if there were announcing to protonsing as that forms world be aregued if there were announcing to protonsing as that there used, activities that of provided exercationamental advances and formation of processing that provided exercationamental advances and enablesis.



- Write out wantly non-other the Canop's goal is for these on its plan if we have other they want.
 The Canop was non-heredown planning due that is an off
- a plor is its outpart print point over.
 The Group value transportation score by methy operations.
- When the County descipts and approved a new stree regressibility, for the outpress basisses it will always
- Francial), P is a draw, for the Group to antibus pre-

ba

Forky are not designed as maintened to the set
Lond are standards must be arreported out the

EXISTING CONDITIONS PLANNING CONTEXT

February. 2008

JE JACOB

JACKSON HIGHWAY VISIONING

RACEAMENTO COLLET CALIFORNIA

Outreach

- Stakeholder Interviews
- 1st Community Workshops
- 2nd Community Workshops
- Meetings with:
 - County departments
 - Local, state, federal & regional entities
 - Service & infrastructure providers
 - Property owners
 - Others



First Workshops


Preferences & Principles



First Workshops


Series of 4 exercises

- Group Visual Preference Survey
- Community Preferences
- Transportation Priorities
- Core Values



			77	*** **	-	11.114		Inter	****	15.95	e C i er	9 MA	(Period	and the	11.75	0.040	15			
1)	4	1	3	3	4		15)	٠	1	1	1	4	1	29)		1	1.	3		
23		1	2	3		5	16)		4	1	3	4	4	30)	4	1	+	1		ľ
3)		.1	÷.	1		1	17)		1	1	1		1	347		1	1	1		
.4)	4	1	2	.1	.4	1	183		.1	1	(a)		. 1 .	32)		1	1	3	. 4	l
5)	4	.1	2	. 8.	4	8	193		1.8.		. 8.	(4)	5	33)		. 6	3	1		l
6)	4	1	3	1		\$	20)		4	1	1	4	1	34)		1	+	3		
3)	4	1	2	3	4	1	21)		1	1	1	4	1	35)	4	1	1	3	4	
8)	4	4	4	4	. 4	8	223		-1	4	1	4.	4	36)		1	4	1	.4	
99		1	3			1	23)		1	1			3	37)		1	2	1		Ī
10)	¢.	1	2	1	. 4	1	24)		1	1	1		1	38)		L.	1	3	4	Ī
11)		1	.2	1	. 4	5	25)		14	1	1	4	.8	39)		1	4		4	
123	4	1	1	1		1	26)		1	3	1	4	1	40)		1	1	1	14	
13)	4	1	3	3		1	27)			1	н.	4	1							I
14)	0	1	3	3	4	8	28)		1	1	2	6	1							







Feedback from First Workshops

Core Values Exercise – Top 3 Statements

 Each new community should be defined by a centralized town center of civic use, such as a park, school or recreation center.



Feedback from First Workshops

Core Values Exercise – Top 3 Statements

 Each new community should integrate a balance of homes, stores and jobs so that residents can shop and work very near to their home.



Feedback from First Workshops

Core Values Exercise – Top 3 Statements

3. Providing high quality public transit should be a priority to address congestion and air quality issues. I would support higher density development along with some type of supplemental fees in order to ensure that this service is provided.



- Second workshop focused on conceptual land uses and transportation options
- Prepared conceptual maps informed by:
 - General Plan Update
 - Opportunities and Constraints Analysis
 - Visioning Studies
 Outreach



OF 2005-203

General Plan Update

- 26 Public Workshops with Board
- 10 Large Outreach Workshops
- 12 Focus Group sessions
- Countless other meetings

County departments; cities; state, federal & regional entities; service providers; property owners; and numerous other stakeholders

Opportunities and Constraints Analysis



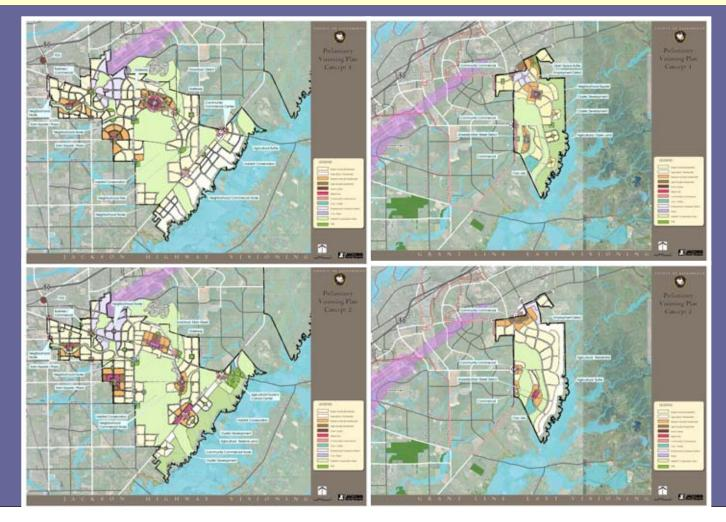
Visioning Studies

- Stakeholder Interviews
- Community workshops
- Letters, emails, phone calls, etc.
- Scores of individual meetings



Second Workshops


Conceptual Land Uses & Transportation Options



How all this information was used

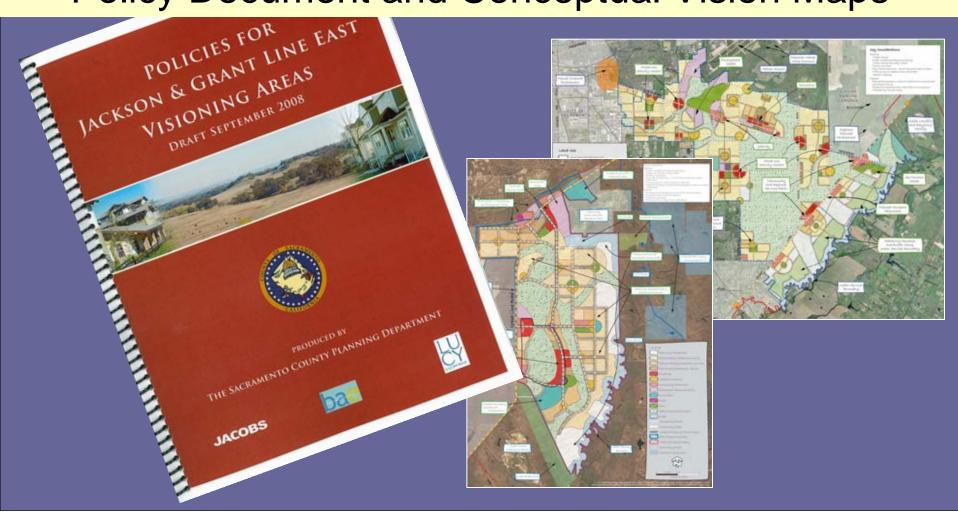
Guided formation of policy document and conceptual maps

- Provided backbone from which the policy document was built
- Refined approach to conceptual land uses & transportation possibilities




Preliminary Results

Policy Document and Conceptual Vision Maps



Visioning Policy Document



- Inform future Master Planning efforts
- Emphasizes sustainability and quality
- Align near and longterm goals

Visioning Policy Document

The Policy Document IS. . .

- ✓ A tool to guide future Master Plans
- A reflection of the County's and workshop participants' core values
- More specific than the General Plan, but less detailed than a Master Plan

The Policy Document IS NOT... ✓ Prescriptive of development style or location ✓ Precluding future Master Planning efforts ✓ Leading directly to development

Visioning Policy Document


Objective:

A downtown will be designed as the dense urban core of the Jackson Highway and Grant Line East Visioning Areas and will represent their cultural, economic and social values.

Policy VP-99:

Create a central square with retail, residential, and other uses oriented toward the square.


Land Use and Development




Energy & Sustainability



Urban Expansion



Biological Resources




Circulation




Multiple Connections




Water Quality and Supply



Stormwater Quality & Flood Control



Parks and Public Spaces



Municipal, Human and Safety Services



Economic Development



Design Guidelines

What they are ...

- Tools to translate policies into the built environment
- Focuses on form and interaction of land uses
- Creates a cohesive framework for future Master Plans



Design Guidelines

What they are **not**...



and



Design Guidelines

Emphasizes:

- Mix of land uses
- Multifunctional neighborhoods
- Composition of centers and cores



Community Centers

- Traditional Neighborhood Design (TND)
- Centered around active uses
- Within a walkable distance from homes




Neighborhood Centers



Residential Guidelines



Commercial Guidelines



Mixed Use & Transit Oriented Development



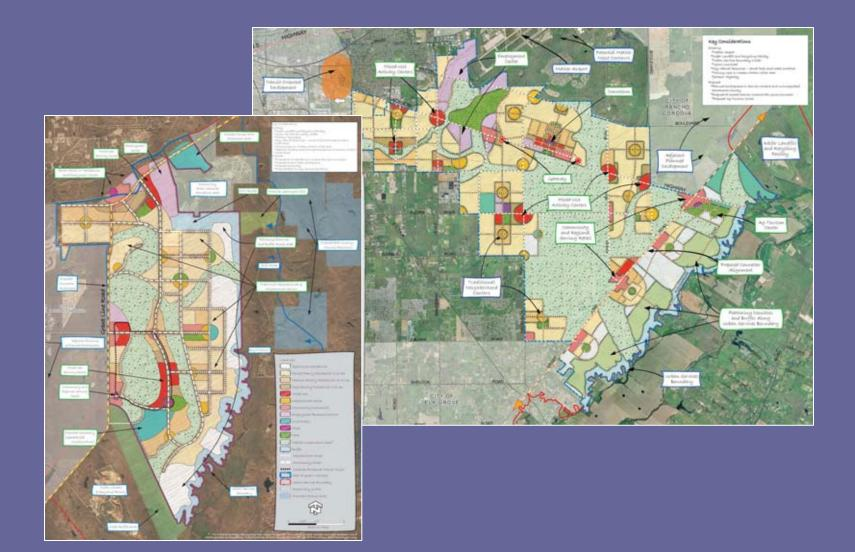
Parks, Public and Civic Uses



Habitat/Conservation Spaces



Conceptual Vision Maps



Conceptual Vision Maps

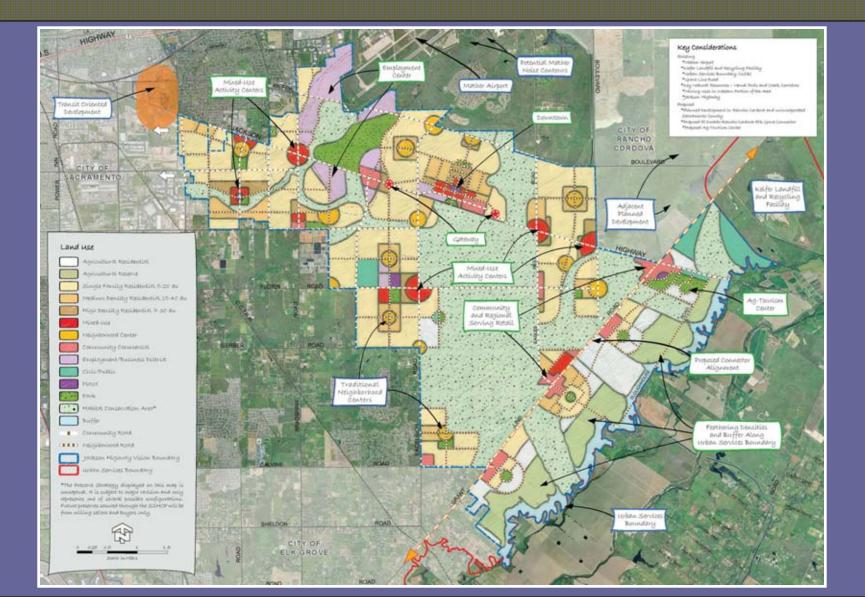
- Visual representation of one way the County's vision for this area, as outlined in the policy document, may be implemented.
- Offer ideas and guidance for General Plan and future planning efforts
- NOT intended to convey parcel-level detail, nor are they "land use plans" that will lead directly to development.

Conceptual Vision Maps

Developed based on the following principles:

- Create complete communities
- Provide housing options
- Provide close and convenient transportation options
- Create new employment and economic development opportunities
- Protect and preserve agriculture, open space and natural resources

Jackson Highway Conceptual Vision



Grant Line East Conceptual Vision



Tonight we've covered: 1. Intro and Background 2. Overview of Process 3. Preliminary Results Policy Document Conceptual Maps



Now...

- Answer questions
- Discuss and receive comments about preliminary products
- Hear testimony from the public



Recommendations

- Review the results of the Jackson Highway and Grant Line East Visioning studies, as illustrated in Attachments A through N, and provide comments.
- Accept the results of the Visioning studies and use this information to inform future planning studies in the Jackson Highway and Grant Line East areas.
- Forward the results of the Visioning studies and associated comments to the Board of Supervisors.

Next steps

- Board Workshop in October
- Discuss where we go from here

